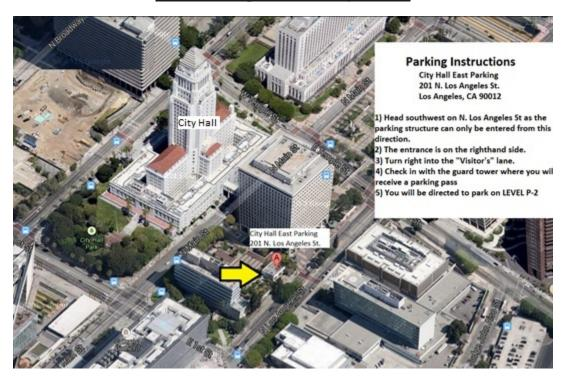
## How to get to City Hall



PARKING: Parking is under City Hall East (200 N. Main Street, LA 90012), and its entrance is on the west side of Los Angeles Street, between Temple St. and 1st Street. Enter the parking lot, follow the directions from the attendant, take the elevator to the ground floor and exit City Hall East, walk across Main Street, and enter City Hall where security will direct you to the third floor.

LA Metro maps and timetables: <a href="https://www.metro.net/riding/maps/">https://www.metro.net/riding/maps/</a>



## **Driving instructions to City Hall**

**From the North**, take the 101 freeway, exit on Los Angeles St. Make a Right off the ramp onto Los Angeles (going south)

From the South, take the 110 freeway, exit on 4th St (One Way Street).

Take 4<sup>th</sup> Street to Main Street and

Make a left onto Main Street go to Temple

Temple make a Right, go to Los Angeles

Los Angeles make a Right

For Both (North and South) Enter the Parking Structure from Los Angeles Street
Located between Temple St. and 1<sup>st</sup> Street
(if you get to 1<sup>st</sup> Street you've gone too far)
You must check-in at the parking booth
You must show proof of identification

You will be directed to drive underground to the P2 level. (You are now under City Hall East).

After you have parked: To visit City Hall, take the elevator to the 2<sup>rd</sup> floor.

Cross Main Street (you'll notice a bridge connecting

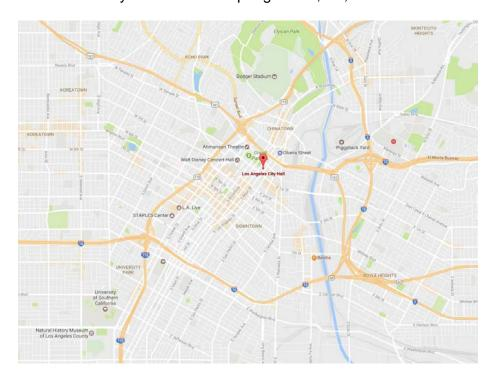
City Hall East and City Hall overhead. Go into City Hall and check in with the guard and show your driver's license and go through metal detectors

## **Addresses**

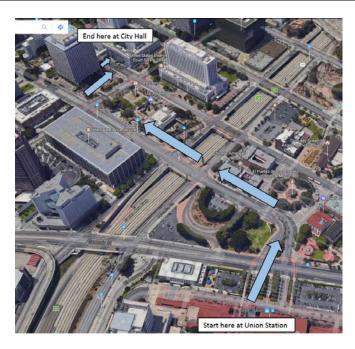
City Hall South, is 111 E 1<sup>st</sup> Street, LA 90012

City Hall East is 200 N. Main Street, LA 90012 (park here)

City Hall is 200 N. Spring Street, LA, 90012



## Walking directions if you are arriving from Union Station



LA Metro maps and timetables: <a href="https://www.metro.net/riding/maps/">https://www.metro.net/riding/maps/</a>